# Lower Savannah-Salkehatchie River Basin Planning Public Meeting #2

- 1. Welcome and Opening Remarks Dr. Jeff Allen, Clemson University
- 2. Why We Are Here Ken Rentiers, SCDNR, Deputy Director of the Land, Water & Conservation Division

  Why is water planning important to all South Carolina citizens?

  Where are we in the planning process, how did we get here, and where are we going?
- **3. Lower Savannah-Salkehatchie River Basin Planning** Scott Harder, SCDNR, Hydrologist What is a River Basin Plan and how will the River Basin Plan be developed?

Let us hear from you. We welcome your questions and feedback.

- 4. Next Steps for Lower Savannah-Salkehatchie River Basin Planning Scott Harder, SCDNR

  What is the schedule for planning activities in the Lower Savannah-Salkehatchie basin?

  How can stakeholders apply to be on the Lower Savannah-Salkehatchie River Basin Council?

  What are other ways stakeholders can be involved?
- 5. Saluda River Basin Planning KC Price, Chairman of the Saluda River Basin Council

  The Saluda River Basin Council Chairman will share his perspective on State water planning and his experience with the Saluda basin planning process.
- **6. Comments from the Planning Process Advisory Committee and Q&A Session** moderated by Dr. Jeff Allen, Clemson University.

  \*\*PPAC members will share their perspectives on water planning and along with SCDNR address any comments or questions about the Planning Framework and river basin planning activities.

# Lower Savannah-Salkehatchie River Basin Planning Public Meeting #2

- 1. Welcome and Opening Remarks Dr. Jeff Allen, Clemson University
- 2. Why We Are Here Ken Rentiers, SCDNR, Deputy Director of the Land, Water & Conservation Division Why is water planning important to all South Carolina citizens?

  Where are we in the planning process, how did we get here, and where are we going?
- **3. Lower Savannah-Salkehatchie River Basin Planning** Scott Harder, SCDNR, Hydrologist What is a River Basin Plan and how will the River Basin Plan be developed?
- 4. Next Steps for Lower Savannah-Salkehatchie River Basin Planning Scott Harder, SCDNR

  What is the schedule for planning activities in the Lower Savannah-Salkehatchie basin?

  How can stakeholders apply to be on the Lower Savannah-Salkehatchie River Basin Council?

  What are other ways stakeholders can be involved?
- 5. Saluda River Basin Planning KC Price, Chairman of the Saluda River Basin Council

  The Saluda River Basin Council Chairman will share his perspective on State water planning and his experience with the Saluda basin planning process.
- 6. Comments from the Planning Process Advisory Committee and Q&A Session moderated by Dr. Jeff Allen, Clemson University.

  \*\*PPAC members will share their perspectives on water planning and along with SCDNR address any comments or questions about the Planning Framework and river basin planning activities.

  \*\*Let us hear from you. We welcome your questions and feedback.



Lower Savannah-Salkehatchie River Basin Planning – Public Meeting #2

North Augusta Community Center – North Augusta, SC

August 29th, 2023

Ken Rentiers, Deputy Director – Land, Water, and Conservation Division SC Department of Natural Resources



#### Why Are We Here?


"The effective management of South Carolina's water resources is beyond the scope of any one agency or organization and will require cooperation and shared responsibility among federal, state, and local agencies, as well as public and private parties."

- South Carolina Water Plan (2004)



#### Water Use in South Carolina



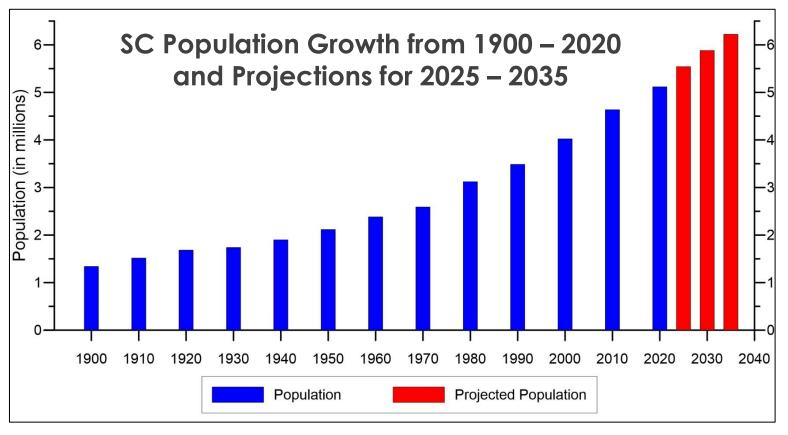


# Why State Water Planning?



#### **Population Growth** → **Increased Water Demand**

- From 1990 2020, SC population increased from 3.5 to 5.1 million and is forecasted to increase to 6.2 million by 2035.
- Our growing population may increase future water demands and may increase competition for our water supplies.



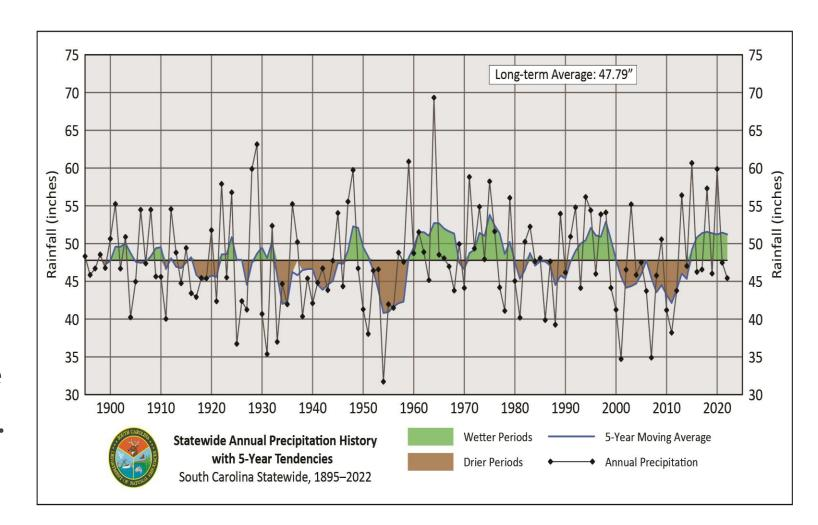
Data from the SC Office of Revenue and Fiscal Affairs, 2021, and U.S. Census Bureau, 2021.

# Why State Water Planning?



#### **Drought**

SC generally has an abundance of water, but recent droughts (1998-2002, 2007-2008, 2011-2012, 2016, 2019, 2021) have stressed the State's water resources.



# Why State Water Planning?



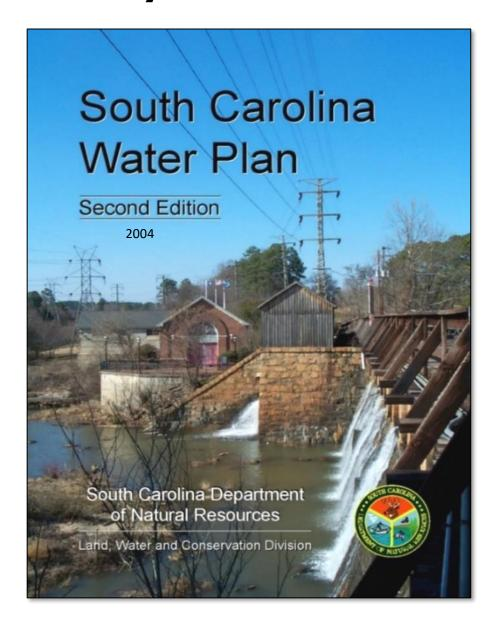
Tree-ring studies indicate the occurrence of more severe and longer-term droughts (Mega-droughts) over the past 400 years.

Uncertainty in future droughts + increased water demand = the need for comprehensive State and river basin planning.



## History of State Water Planning



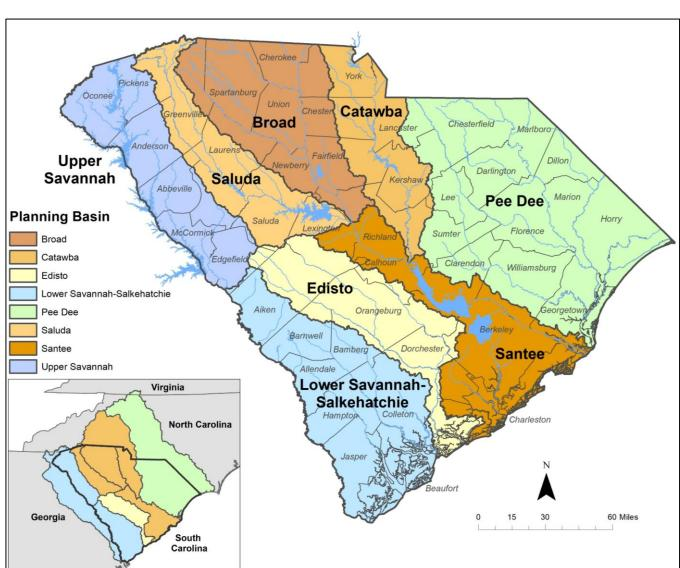


- SCDNR is legislatively mandated to develop a State Water Plan.
- SCDNR published the first edition of the State Water Plan in 1998.
- In 2004, SCDNR published the second edition of the South Carolina Water Plan incorporating lessons learned from the drought of 1998-2002.
- One recommendation was to develop a regional water plan for each major river basin in the State.

## South Carolina's Eight Planning Basins



- River Basin Plans will be developed for the State's eight major river basins using a "bottom-up" approach where stakeholders in each basin lead the development of their basin plan.
- Collectively, the River Basin
   Plans will form the foundation
   of a new State Water Plan.

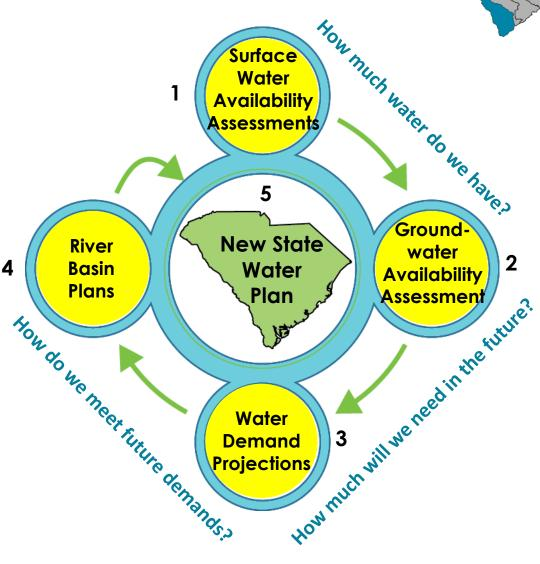


## **Five-step Process**

- 1. Surface Water Assessments completed in 2017 for each basin (CDM Smith, Inc).
  - Several models recently updated.
- 2. Groundwater Assessment completed in 2021 (USGS).
  - 3 regional models to be developed over the next several years.
- **3. Water Demand Projections** methodology report completed in October 2019.
  - Projections completed for Edisto and Broad basins.
  - Projections for Pee Dee, Saluda, and Upper Savannah basins in progress.

#### 4. River Basin Plans

- Publication of South Carolina State Water Planning Framework.
- River Basin Plan for Edisto is complete.
- Broad, Pee Dee, Catawba, Saluda, and Upper Savannah basin planning in progress.
- Lower Savannah-Salkehatchie basin is the 7<sup>th</sup> basin to begin planning activities.
- 5. State Water Plan River Basin Plans will form the foundation of a new State Water Plan.



















## Stakeholder Participation



**Edisto River Basin Council Field Trip** 



**PPAC Meeting** 



**Broad River Basin Council Meeting** 



Pee Dee River Basin Council Meeting



Edisto Basin Water Demand Projection Stakeholder Meeting



**SWAM Model Stakeholder Meeting** 



# Planning Process Advisory Committee

- Convened by SCDNR in March 2018.
- Purpose develop a guidance document (Planning Framework) for developing River Basin Plans and for updating the State Water Plan.
- South Carolina State Water Planning Framework (Planning Framework) was published in October 2019 after an 18-month process.



Carolina Department of Natural Resources

Planning Framework is available for review and download at: <a href="https://hydrology.dnr.sc.gov/water-planning-framework.html">https://hydrology.dnr.sc.gov/water-planning-framework.html</a>

#### **PPAC Committee Members**

Jeffery Allen
David Baize

David Bereskin/Jeff Boss

**Jesse Cannon** 

Fred Castles, III

**Clay Duffie** 

**Steve Hamilton** 

**Erika Hollis** 

J.J. Jowers, Jr.

**Eric Krueger** 

Jeff Lineberger

Jill Miller

Dean Moss, Jr.

Myra Reece

**Ken Rentiers** 

Bill Stangler

**Landrum Weathers** 

**Scott Willett** 

**Charles Wingard** 

**Clemson University** 

SCAWWA/WEASC

**Greenville Water** 

**Santee Cooper** 

Catawba-Wateree Water

**Management Group** 

Mt. Pleasant Waterworks (retired)

The Dunes Golf and Beach Club

**Upstate Forever** 

Bamberg County citizen, Edisto

Engineers and Surveyors, Inc.

**The Nature Conservancy** 

**Duke Energy** 

**South Carolina Rural Water Association** 

Beaufort Jasper WSA (retired)

**South Carolina Department of** 

**Health and Environmental Control** 

South Carolina Department of Natural Resources

**Congaree Riverkeeper** 

**Farmer** 

**Anderson Regional Joint Water System** 

Walter P. Rawl and Sons, Inc.



#### For more information, visit:

https://www.clemson.edu/public/waterassessment/State\_Water\_Planning\_Process\_ Advisory\_Committee.html




#### **Contents of Planning Framework**

#### Sections:

- 1. Executive Summary
- 2. Introduction
- 3. River Basin Planning Process
- 4. Methodologies for Evaluating Water Availability
- 5. River Basin Plan Table of Contents
- 6. River Basin Planning Process Implementation
- 7. River Basin Plan Implementation
- 8. State Water Plan

Appendix: River Basin Council Bylaws



Planning Framework is available for review and download at:

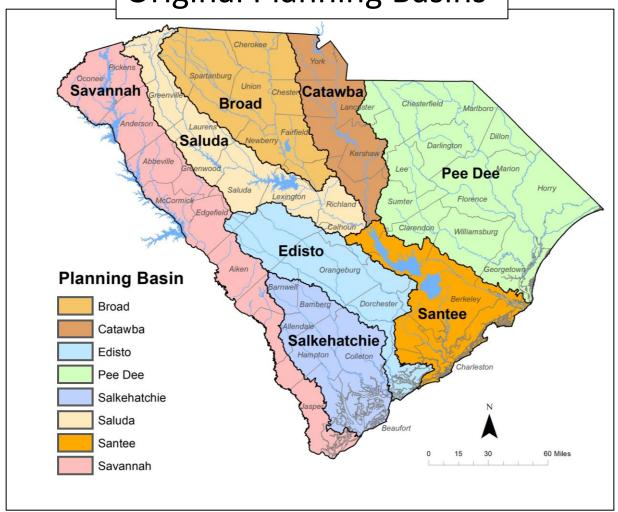
https://hydrology.dnr.sc.gov/water-planning-framework.html

# SC River Basin Planning: Status and Long-term Schedule

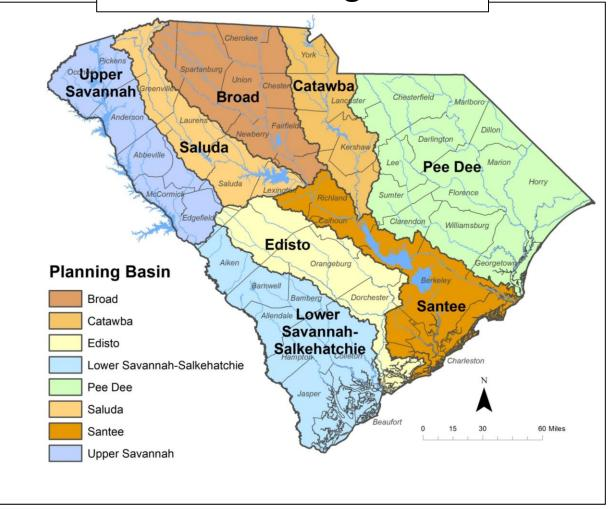
## Recent Changes to Planning Basin Boundaries







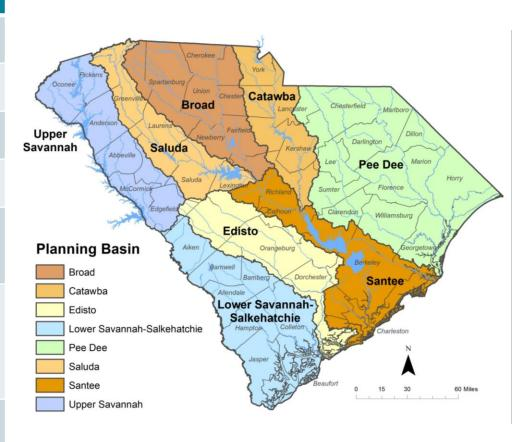
#### **Revised Planning Basins**



# River Basin Planning Current Status



Basin	Status				
Edisto	Completed				
Broad	March 2022 – present				
Pee Dee	June 2022 – present				
Saluda	March 2023 – present				
Upper Savannah	July 2023 – present				
Lower Savannah/ Salkehatchie	Scheduled to begin Fall 2023				
Santee	Scheduled to begin Spring 2024				
Catawba	CWWMG's Integrated Resource Plan in progress				



#### State Water Plan - Schedule




Basin	2021	2022	2023	2024	2025	2026
Edisto						
Broad						
Pee Dee						
Catawba						
Saluda						
Upper Savannah						
Lower Savannah/ Salkehatchie						
Santee						
State Water Plan						

#### Edisto River Basin Plan

- First plan to be completed.
- Executive Summary and Edisto River Basin Plan available at:

https://hydrology.dnr.sc.gov/edisto-river-basin-plan.html



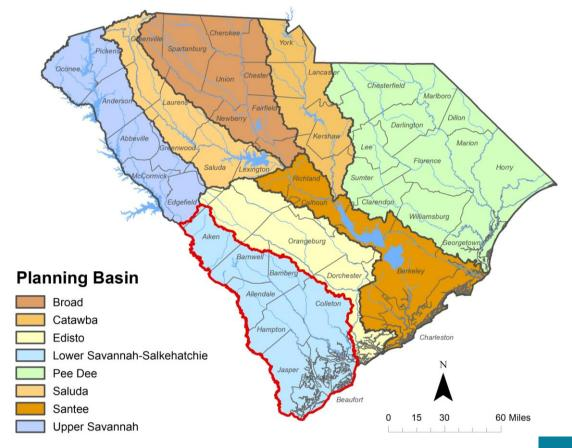


#### Where Are We Now?



Ready to start the Lower Savannah-Salkehatchie River basin planning process under the guidance of the Planning Framework





# Lower Savannah-Salkehatchie River Basin Planning Public Meeting #2



- 1. Welcome and Opening Remarks Dr. Jeff Allen, Clemson University
- 2. Why We Are Here Ken Rentiers, SCDNR, Deputy Director of the Land, Water & Conservation Division Why is water planning important to all South Carolina citizens?

  Where are we in the planning process, how did we get here, and where are we going?
- 3. Lower Savannah-Salkehatchie River Basin Planning Scott Harder, SCDNR, Hydrologist What is a River Basin Plan and how will the River Basin Plan be developed?
- 4. Next Steps for Lower Savannah-Salkehatchie River Basin Planning Scott Harder, SCDNR

  What is the schedule for planning activities in the Lower Savannah-Salkehatchie basin?

  How can stakeholders apply to be on the Lower Savannah-Salkehatchie River Basin Council?

  What are other ways stakeholders can be involved?
- 5. Saluda River Basin Planning KC Price, Chairman of the Saluda River Basin Council

  The Saluda River Basin Council Chairman will share his perspective on State water planning and his experience with the Saluda basin planning process.
- 6. Comments from the Planning Process Advisory Committee and Q&A Session moderated by Dr. Jeff Allen, Clemson University.

  \*\*PPAC members will share their perspectives on water planning and along with SCDNR address any comments or questions about the Planning Framework and river basin planning activities.

  \*\*Let us hear from you. We welcome your questions and feedback.


# What is a River Basin Plan?

#### What is a River Basin Plan?



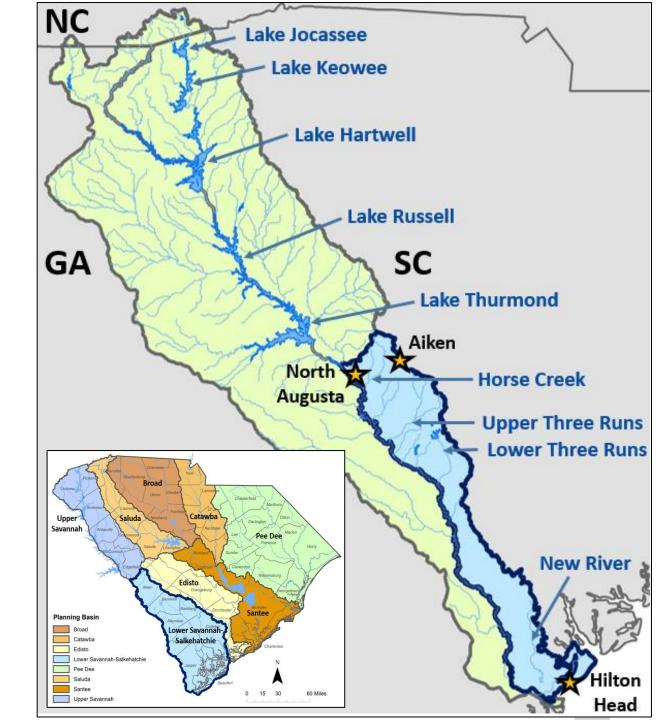
#### A River Basin Plan answers four questions:

- 1. What is the basin's current available water supply and demand?
- 2. What are the current permitted and registered water uses?
- 3. What will be the basin's water demand over the Planning Horizon, and will the water supply meet the demand?
- 4. What water management strategies will be employed to ensure the supply meets or exceeds the projected demand over the Planning Horizon?



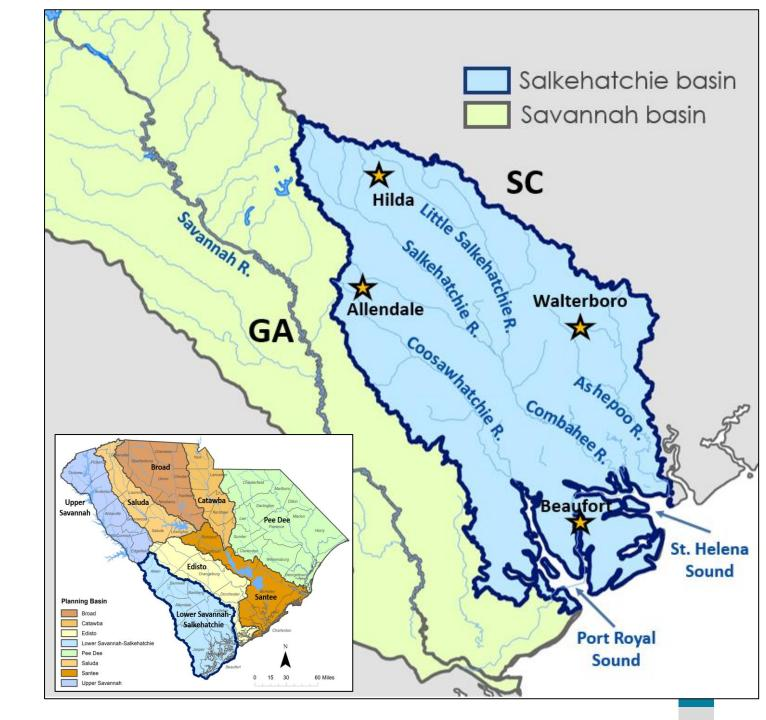
#### Savannah Basin Overview

- Length = 314 miles, with headwaters in the mountains of SC, GA, and NC.
- Spans 3 states NC, GA, SC.
- Area = 10,971 sq. mi.
  - GA 5,821 sq. mi. (53.1%)
  - SC 4,979 sq. mi. (45.4%)
  - NC 171 sq. mi. (1.6%)
- Upper basin dominated by reservoirs operated by Duke Energy and the U.S. Army Corps of Engineers.
- Lower Savannah Basin:
  - 1,759 sq. mi.
  - Outside of Savannah River Site, no major reservoirs.



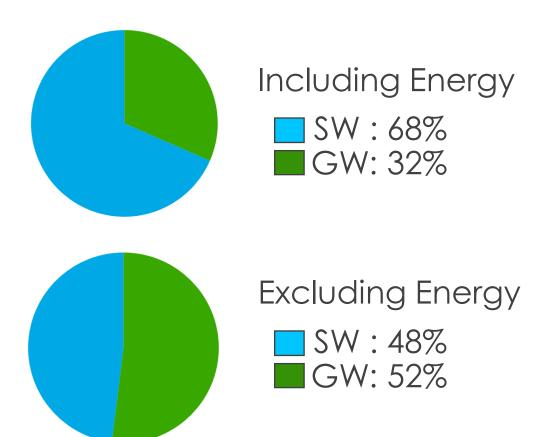
## Salkehatchie Basin Overview

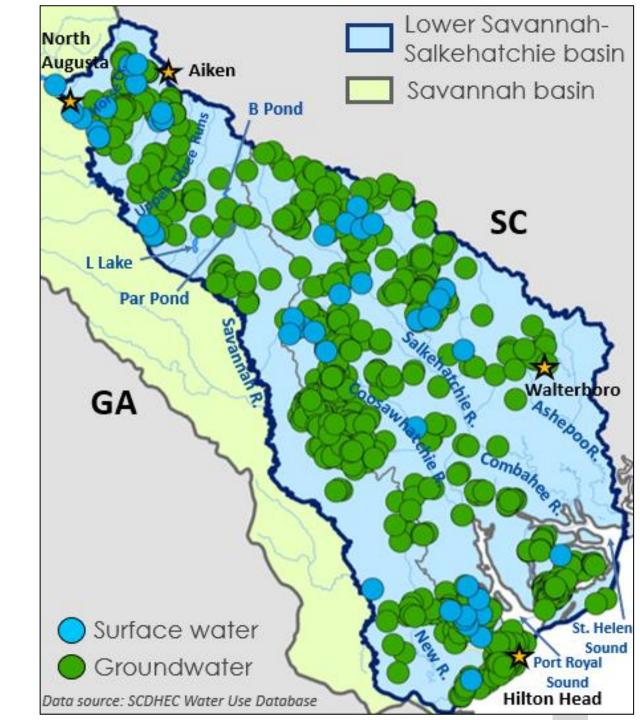
- Basin entirely lies in SC.
- Area = 2,725 sq. mi.
- Salkehatchie, Coosawhatchie, and Ashepoo are the major rivers draining the middle and lower Coastal Plain regions in the basin.
- No major reservoirs.
- The basin contains the most extensive estuarine water bodies in the State.



## Lower Savannah-Salkehatchie Water Use

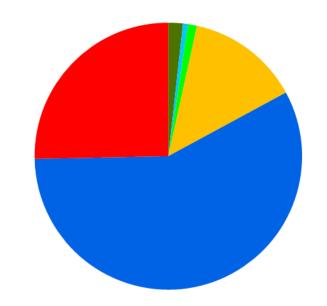
 Both surface water and groundwater are important resources in the basin.

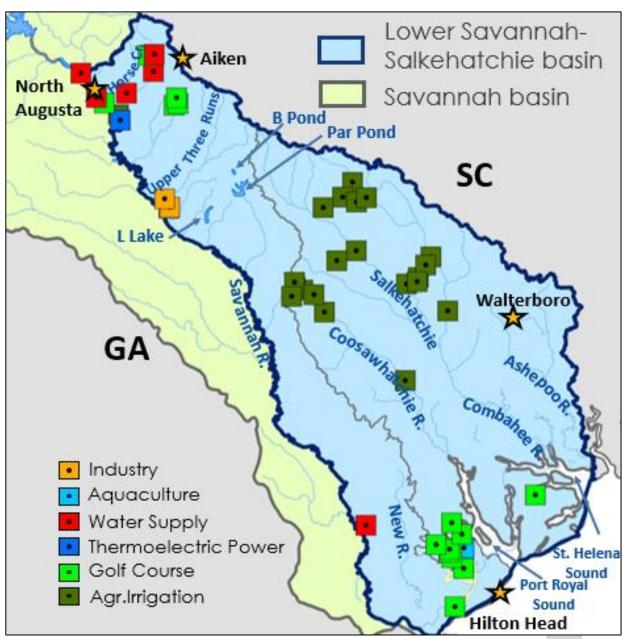




#### Reported SC Surface Water Withdrawals

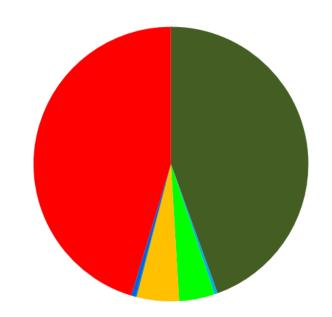
- Thermoelectric Power (58%)
- Water Supply (25%)
- Industry (14%)
- Agr. Irrigation (2%)
- Golf Course (1%)
- Aquaculture (1%)

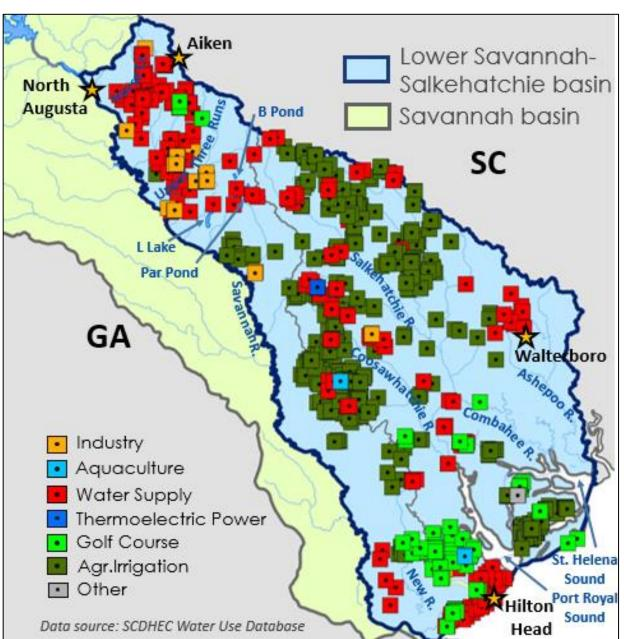




## Reported SC Groundwater Withdrawals

- Water Supply (45%)
- Agr. Irrigation (44%)
- Industry (5%)
- Golf Course (4%)
- Thermoelectric Power (1%)
- Aquaculture (<1%)
- Other (<1%)</p>





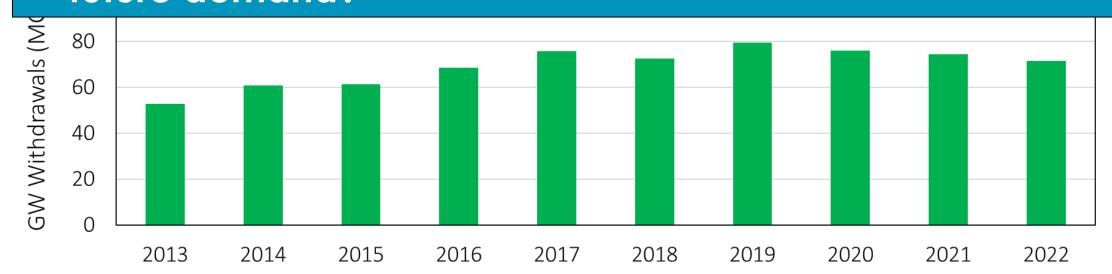
# Reported Water Withdrawals (2013 – 2022)



Surface Water Withdrawal (MGD)



- How will this demand change over the next 50-years?
- Will we have enough water to meet those demands?
- If not, how can we manage our water resources to meet future demand?






# **Guiding Principles**

- Water is a limited natural resource and is a major factor for economic development and environmental protection.
- River Basin Plans should strive for the equitable use of water resources with the goal of ensuring water is available for all uses, when and where needed, throughout the Planning Horizon and under drought conditions.
- River Basin Plans should protect the public's health and well-being and should balance social, economic, and environmental needs.

#### Features of a River Basin Plan

- Stakeholder-developed.
- Covers a 50-year Planning Horizon.
- Considers both surface water and groundwater resources.
- Current focus is on water quantity not water quality with emphasis on drought conditions.
- Not a regulatory document but may include recommendations regarding State water policy, law, and regulations.
- Updated every 5-years water planning will be an ongoing process.
- Supported by hydrologic data, models, and water-demand projections.



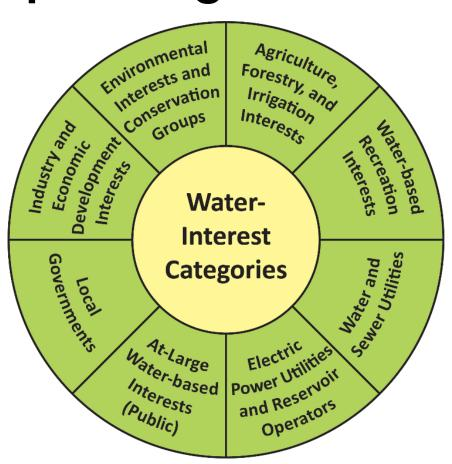
#### River Basin Plan Table of Contents

- 1. Introduction
- 2. Description of the Basin
- 3. Water Resources of the Basin
- 4. Current and Projected Water Demand
- Comparison of Water Resource Availability and Water Demand
- 6. Water Management Strategies
- 7. Water Management Strategy Recommendations
- 8. Drought Response
- 9. Policy, Legislative, Regulatory, Technical, and Planning Process Recommendations
- 10. Implementation Plan

# How will the River Basin Plan be Developed?

# Planning Framework calls for the formation of a River Basin Council (RBC) in each planning basin

- Stakeholder-led team responsible for developing the River Basin Plan.
- 25-30 members representing 8 interest categories.
- Governed by a set of Bylaws.
- Consensus based decision-making process.
- Chair and Vice-Chair elected by RBC.



River Basin Plans will be developed over a 2-year period

#### **RBC** Roles and Responsibilities

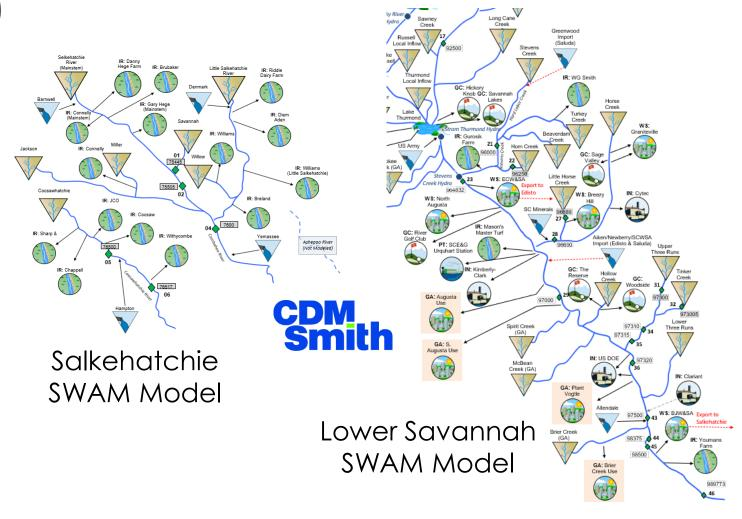
- Identify water shortages or conflicts using hydrologic models.
- Recommend strategies to mitigate or eliminate water use conflicts or water shortages.
- Communicate with stakeholders and the public on water planning activities.
- Coordinate with other formal water planning bodies.
- Recommend changes to water policy or legislation or to the water planning process.
- Help draft River Basin Plans.
- Update River Basin Plans every 5years and amend the plans as needed.



## Lower Savannah and Salkehatchie Surface

Water Models (SWAM)

Models are decisionmaking tools used to assess water availability and management strategies, and will support the development of the River Basin Plan




Updated models will be available at:

https://hydrology.dnr.sc.gov/surface-water-models.html

# Lower Savannah-Salkehatchie Groundwater Model







- •USGS Coastal Plain Groundwater model completed in 2021.
  - Regional model will be developed in coming year.
- Model is a decision-making tool used to assess groundwater availability and management strategies and will support the development of River Basin Plans.
- More information can be found at <a href="https://hydrology.dnr.sc.gov/groundwater-models.html">https://hydrology.dnr.sc.gov/groundwater-models.html</a>.

## Water Demand Projections

- Water-demand methodology report released in October 2019 and available at:
  - <a href="https://hydrology.dnr.sc.gov/water-demand.html">https://hydrology.dnr.sc.gov/water-demand.html</a>.
- Projections will be used in surface water model to assess future water availability and will support the development of River Basin Plans.
- Water-demand projections for the Lower Savannah-Salkehatchie basin will be developed by Clemson University and SCDNR.
- RBC will have opportunity to review and provide feedback on the basin's water-demand projections.







## **RBC Support**



- Contractors (solicited and hired by SCDNR):
  - Meeting Facilitation (CDM Smith)
  - Meeting Coordination/Public Outreach (Clemson University) administrative and logistical support
  - Surface Water Modeling Technical support (CDM Smith)
  - Groundwater Modeling Technical Support (USGS)
  - River Basin Plan report writing (CDM Smith)
- Other State and Federal Agencies:
  - RBCs can request agencies to serve as Advisors.
  - Participate in RBC meetings and subcommittee meetings as requested.
- RBCs can request input from other outside Advisors.

**PPAC and SCDNR** will continue to provide oversight of the river basin planning process.

## Coordination with other Planning Bodies

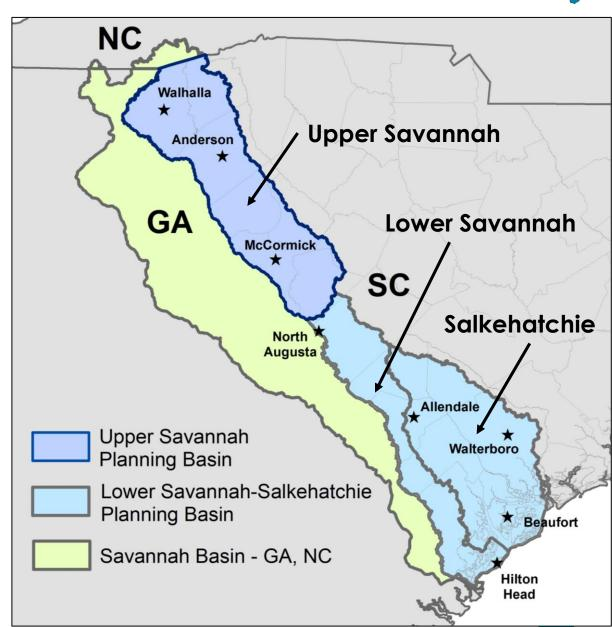


- Planning Framework recognizes the existence of other formal water planning groups and drought management groups.
- Planning Framework emphasizes coordination with such groups and provides general guidelines.
- Inter-basin River Councils (IRCs):
  - Made up of RBC members from two or more basins.
  - A forum for adjoining basins to communicate and coordinate on mutual interests and to resolve conflicts.

## Coordination with Upper Savannah RBC



- Upper Savannah river basin planning activities began in July 2023.
- An IRC will be formed between the Upper Savannah planning basin and the Lower Savannah-Salkehatchie planning basin.
- IRC will meet quarterly to coordinate planning activities.



## Upper Savannah RBC

### **Planning Team**

- Clemson
  - Coordination
  - Public Outreach
- CDM Smith
  - Facilitation
  - SW Tech Support
- SCDNR
  - Oversight
  - Education
- SCDHEC
  - Education









Name	Organization	Interest Category
Mack Beaty, IV	Beaty Farms	
Chuck Connolly	Carolina's Golf Course Superintendent Association	Agriculture, Forestry, and Irrigation
Daniel Milam	Milam Farms	
Jill Miller	SC Rural Water Association	At-Large
Dan Murph	Murph Investments, LLC	
Harold Shelley	Friends of the Savannah River Basin	
Tonya Winbush	Veterans of Foreign Wars/Adopt-A-Stream	
Carl Price	Santee Cooper - Rainey Station	Electric-Power Utilities
Alan Stuart	Duke Energy	
Tonya Bonitatibus	Savannah Riverkeeper	Environmental Interests
John Hains	Friends of Lake Keowee Society	
Katie Hottel	Upstate Forever	
Cole Rogers	Delux Construction, Inc.	Industry and Economic Development
Mark Warner	McCormick and Abbeville County Economic  Development	
Will Williams	Western SC Economic Development Partnership	
Reagan Osbon	City of Westminster	Local Governments
Jon Batson	Anderson County	
Cheryl Daniels	McCormick CPW	Water and Sewer Utilities
Tim Hall	Abbeville Public Utilities	
Jeff Phillips	Greenville Water	
Melisa Ramey	Seneca Light and Water	
Scott Willett	Anderson Regional Joint Water System	
Billy Owens	Lake Hartwell Sail and Power Squadron	Water-Based Recreation

# Lower Savannah-Salkehatchie River Basin Planning Public Meeting #2



- 1. Welcome and Opening Remarks Dr. Jeff Allen, Clemson University
- 2. Why We Are Here Ken Rentiers, SCDNR, Deputy Director of the Land, Water & Conservation Division Why is water planning important to all South Carolina citizens?

  Where are we in the planning process, how did we get here, and where are we going?
- **3. Lower Savannah-Salkehatchie River Basin Planning** Scott Harder, SCDNR, Hydrologist What is a River Basin Plan and how will the River Basin Plan be developed?
- 4. Next Steps for Lower Savannah-Salkehatchie River Basin Planning Scott Harder, SCDNR

  What is the schedule for planning activities in the Lower Savannah-Salkehatchie basin?

  How can stakeholders apply to be on the Lower Savannah-Salkehatchie River Basin Council?

  What are other ways stakeholders can be involved?
- 5. Saluda River Basin Planning KC Price, Chairman of the Saluda River Basin Council

  The Saluda River Basin Council Chairman will share his perspective on State water planning and his experience with the Saluda basin planning process.
- 6. Comments from the Planning Process Advisory Committee and Q&A Session moderated by Dr. Jeff Allen, Clemson University.

  \*\*PPAC members will share their perspectives on water planning and along with SCDNR address any comments or questions about the Planning Framework and river basin planning activities.

  \*\*Let us hear from you. We welcome your questions and feedback.

## River Basin Planning Schedule



### **Aug - Sept 2023**

- Public kick-off meetings
- Solicit RBC applications

### **Sept - Oct 2023**

- Appoint RBC members
- Planning Team
   (SCDNR, SCDHEC,
   Clemson, contractors)
   begins to meet

#### Oct 2023

First RBC meeting

### Nov 2023 – Sep 2025

Monthly RBC meetings

#### Oct 2025

Completed River
 Basin Plan

## RBC Membership Qualifications and Considerations



- SCDNR appointments based on the following criteria:
  - Applicant's credentials
    - Knowledgeable and experienced in their interest category.
    - Must either reside, work or officially represent an entity having a significant water resource interest in the basin.
    - Additional qualifiers membership on the State Drought Response Committee, for example.
  - Recommendations and endorsements submitted by various interest groups or organizations.
  - Geographic diversity.
  - PPAC recommendations.


SCDNR will strive for a balanced RBC representation!

## Membership Terms and Commitment Considerations

- Initial terms are 2, 3 or 4 years.
- Subsequent terms of 3 years (each additional term subject to SCDNR approval).
- RBC members can serve up to 3 consecutive terms.
- Considerations for RBC applicants:
  - Multi-year commitment.
  - Monthly in-person meetings (held during normal business hours).
  - Subcommittee meetings.
  - Review of various technical reports and other documents.
  - Help write and review the River Basin Plan.
  - Annual meetings between iterations of the River Basin Plan (possibly higher frequency).

## Lower Savannah- Salkehatchie River Basin Council Application Process

Applicants should carefully consider the time commitment and workload required to be an RBC member.



https://hydrology.dnr.sc.gov/lowsav-basin-planning.html

## **RBC Application Process**



- Application period: August 24<sup>th</sup> September 15<sup>th</sup>, 2023.
- Application forms available on SCDNR website:

https://hydrology.dnr.sc.gov/lowsav-basin-planning.html

- Application forms and recommendations should be sent to Ken Rentiers (see application for contact information).
- Application review period: September 16th Sept 29th, 2023.
  - PPAC will review applications and make recommendations to SCDNR.
- Final selection and notification by October 6<sup>th</sup>, 2023.
- Applicants not appointed for membership may be placed on a waiting list.






- Guidelines for stakeholder and public participation described in Section 3.7 of Planning Framework.
- Public meetings (3 to 4 per basin):
  - Prior to first RBC meeting "kickoff" meeting(s).
  - After draft River Basin Plan is released.
  - After final River Basin Plan is released.
- Draft River Basin Plan public review period (30 days).
- RBC meetings:
  - · Open to the public.
  - · Each meeting will include public comment period.

## **SCDNR Hydrology Website**





https://hydrology.dnr.sc.gov/water-planning.html

#### Site will host:

- Announcements/Calendar of Events
- Access to water planning documents Planning Framework, technical reports
- RBC meeting materials agendas, presentations, recordings



https://hydrology.dnr.sc.gov/lowsav-basinplanning.html

# Lower Savannah-Salkehatchie River Basin Planning Public Meeting #2



- 1. Welcome and Opening Remarks Dr. Jeff Allen, Clemson University
- 2. Why We Are Here Ken Rentiers, SCDNR, Deputy Director of the Land, Water & Conservation Division Why is water planning important to all South Carolina citizens?

  Where are we in the planning process, how did we get here, and where are we going?
- **3. Lower Savannah-Salkehatchie River Basin Planning** Scott Harder, SCDNR, Hydrologist What is a River Basin Plan and how will the River Basin Plan be developed?
- 4. Next Steps for Lower Savannah-Salkehatchie River Basin Planning Scott Harder, SCDNR

  What is the schedule for planning activities in the Lower Savannah-Salkehatchie basin?

  How can stakeholders apply to be on the Lower Savannah-Salkehatchie River Basin Council?

  What are other ways stakeholders can be involved?
- 5. Saluda River Basin Planning KC Price, Chairman of the Saluda River Basin Council

  The Saluda River Basin Council Chairman will share his perspective on State water planning and his experience with the Saluda basin planning process.
- 6. Comments from the Planning Process Advisory Committee and Q&A Session moderated by Dr. Jeff Allen, Clemson University.

  \*\*PPAC members will share their perspectives on water planning and along with SCDNR address any comments or questions about the Planning Framework and river basin planning activities.

  \*\*Let us hear from you. We welcome your questions and feedback.

# Lower Savannah-Salkehatchie River Basin Planning Public Meeting #2



6. Comments from the Planning Process Advisory Committee and Q&A Session – moderated by Dr. Jeff Allen, Clemson University.

PPAC members will share their perspectives on water planning and along with SCDNR address any comments or questions about the Planning Framework and river basin planning activities.

Let us hear from you!
We welcome your
questions and feedback.

Contact Information: Scott Harder

harders@dnr.sc.gov

864-986-6254

